

ENCAMPMENTS - DUMPING Guadalupe River - San Jose, CA (Blossom Hill Rd. – Highway I-880)

888 North First Street Suite # 204 San Jose, CA 95112 Tel. (408) 288-5888 Fax (408) 993-8728 E-mail - gcrcd@pacbell.net





View of an encampment site on the west bank about 350 yards downstream of Hwy 85. Trash & child's car seat can be seen in the photo. GPS 37.25898, -121.86916





View of a lot of digging and trash in the area of an encampment site. It is unclear why the area was all dug up. GPS 37.25910, -121.86936






View towards the east bank at failing rock weirs & encampment site near Bryan Lane at the site of the old San Jose Water Co. low flow crossing. GPS 37.26795, -121.87818





View downstream at an encampment about 100 yards downstream of the old Hillsdale Ave. Bridge. The camp is just downstream of a large outfall, arrow. GPS 37.27683, -121.87752





View of west bank encampment next to rock weir & outfall, arrow, about 100 yards downstream of the old Hillsdale Ave. Bridge. GPS 37.27733, -121.87781





View downstream at an encampment about 100 yards downstream of the old Hillsdale Ave. Bridge. The right arrow shows the camp and the left arrow shows a large box, which is likely a bathroom on the gravel bar. GPS 37.27789, -121.87800





View of west bank encampment site just upstream of Foxworthy Ave. Clothing and trash scattered all over the bank. GPS 37.27817, -121.87802





View from the west bank towards the east bank just upstream of the Almaden Expwy. Bridge. Trash/clothing from encampment scattered over the bank. GPS 37.28533, -121.87850





View upstream at the Alma St. Bridge. There is a large encampment under the bridge, shown by the arrows but poor lighting makes it hard to see. GPS 37.30966, -121.88549





View of west bank about 100 yards downstream of Virginia St. at the remains of an encampment structure destroyed by the March 10th flood. GPS 37.32079, -121.88838





Guadalupe River - San Jose, CA

November 1998

View upstream at west bank towards Grant St. between I-280 overpasses. Trash/junk scattered along the bank, arrow shows one of many area encampment sites. GPS 37.32398, -121.89047





View towards the east bank about 200 yards downstream of Woz Way, near Observation Point at encampment site & trash along the bank. GPS 37.32757, -121.89108





View upstream under Park Ave., someone is living right on the gabions next to the pedestrian walkway under the bridge GPS 37.32992, -121.89500



Guadalupe - Coyote RCD Guadalupe/Los Gatos - Encampments



View downstream on Los Gatos Creek of encampment site on Confluence Point from the pedestrian bridge over the creek to the point. GPS 37.33341, -121.89905



Guadalupe - Coyote RCD Guadalupe/Los Gatos - Encampments



View of a toilet area, left arrow, the edge of the path down to Confluence Point (Guadalupe River on the right [right arrow], Los Gatos Creek on the left). GPS 37.33365, -121.89898





View of another toilet site on the edge of the path down to Confluence Point (Guadalupe River/Los Gatos Creek confluence). GPS 37.33370, -121.89901



Guadalupe - Coyote RCD Guadalupe/Los Gatos - Encampments



View toward the west bank of Los Gatos of toilet zone right on the edge of the creek in a public attraction area. GPS 37.33370, -121.89901



Guadalupe - Coyote RCD Guadalupe/Los Gatos - Encampments



View of a used condom on the edge of the path down to Confluence Point (Guadalupe River/Los Gatos Creek confluence). GPS 37.33370, -121.89901






View upstream under St. John St. Bridge. The area is being used by the homeless as a toilet. Restrooms at the ranger station & Arena park are often locked. GPS 37.33469, -121.89946





View upstream under St. John St. Bridge. The area is being used by the homeless as a toilet, polluting the river & creating a health hazard. GPS 37.33469, -121.89946





View of large encampment structure about 50 yards downstream of St. John St. There are a large number of encampments in the area & on Los Gatos Creek. GPS 37.33505, -121.89973





View of large encampment structure about 100 yards downstream of St. John St. There are a large number of encampments in the area & on Los Gatos Creek. GPS 37.33544, -121.89984





View downstream at the west bank under the new Julian St. Bridge. Area is being used by the homeless as a toilet, polluting the river & creating a health hazard. GPS 37.33593, -121.89996





View towards the west bank under the Julian St. Bridge. Junk/debris in the channel from large encampment behind the wall. Salmon were trying to spawn in the area, as they couldn't get upstream because of low flow/obstructions & were being poached. GPS 37.33612, -121.90020





View under the new Julian St. Bridge. The area is being used by the homeless as a toilet, polluting the river & creating a health hazard. GPS 37.33620, -121.90019





View under the new Julian St. Bridge. The area is being used by the homeless as a toilet, polluting the river & creating a health hazard. GPS 37.33620, -121.90019





View under the new Julian St. Bridge. The area is being used by the homeless as a toilet, polluting the river & creating a health hazard. GPS 37.33620, -121.90019





View towards the west bank under the Julian St. Bridge. Another encampment is being set up under the bridge next to the channel. GPS 37.33612, -121.90020





View towards the west bank just downstream of the Julian St. Bridge. Junk/garbage from encampments on the bank & in the channel. . GPS 37.33626, -121.90028





View down the east bank & across the channel just downstream of the Julian St. Bridge. Junk/garbage from encampments on the bank & in the channel. GPS 37.33629, -121.90018





View down the east bank just downstream of the Julian St. Bridge. Junk/garbage from an encampment on the bank & in the channel. . GPS 37.33629, -121.90018





View towards the east bank just downstream of the Julian St. Bridge. Junk/garbage from encampments on the bank & in the channel. . GPS 37.33626, -121.90028





View down the east bank just downstream of the Julian St. Bridge. Junk/garbage from encampments on the bank & in the channel. GPS 37.33635, -121.90018





View of a bag of several dozen needles just downstream of the New Julian St. Bridge.





View along the east bank about 20 yds downstream of the Julian St. Bridge. Junk/garbage from encampments are all along the bank & in the channel.





View down the east bank about 50 yards downstream of the Julian St. Bridge. Junk/garbage from encampments all over the bank & in the channel. . GPS 37.33773, -121.90113





View along the east bank about 60 yards downstream of the Julian St. Bridge. Junk/garbage from encampments all along the bank & in the channel. . GPS 37.33670, -121.90050





Guadalupe River - San Jose, CA

November 1998

View of west bank under the old Julian St. Bridge from just downstream of the bridge. There is a large encampment & much trash/garbage under the bridge. GPS 37.33723, -121.90108





View down the west bank just downstream of the old Julian St. Bridge. Much trash/garbage is seen downstream of the bridge from encampments. GPS 37.33707, -121.90136





View from the east bank downstream to the west bank at the site of the old Julian St. Bridge. Top arrows show encampments, bottom arrow shows channel. GPS 37.33720, -121.90095





Guadalupe River - San Jose, CA

November 1998

View down the east bank just downstream of the old Julian St. Bridge. Much trash/garbage is seen downstream of the bridge from encampments.





View down the east bank about 50 yards downstream of the old Julian St. Bridge. Much trash/garbage is seen downstream of the bridge. Photo shows encampment toilet area.





View down the east bank about 20 yards downstream of old Julian St. at a large encampment. Many encampments in the area are trashing the river/riparian area. GPS 37.33737, -121.90117





View down the east bank about 20 yards downstream of the old Julian St. Bridge. Garbage/ trash is seen all along the banks from many area encampments. GPS 37.33737, -121.90117





View from the east bank upstream at encampment site about 15 yards downstream of old Julian St. GPS 37.33732, -121.90118





View from the east bank to the west bank about 25 yards downstream of old Julian St. Top arrows show encampments, bottom arrow shows channel. GPS 37.33739, -121.90120






View from the east bank to the west bank about 40 yards downstream of old Julian St. at several encampments dug into the west bank. GPS 37.33749, -121.90132





View from the east bank to the west bank about 60 yards downstream of old Julian St. at encampments dug into the west bank. GPS 37.33763, -121.90143





View from the east bank to the west bank about 80 yards downstream of old Julian St. at encampments dug into the west bank. GPS 37.33772, -121.90159





View from the east bank to the west bank about 100 yards downstream of old Julian St. at encampments dug into the west bank. GPS 37.33775, -121.90165





View from the east bank to the west bank at encampment site about 75 yards upstream of the UPRR crossing GPS 37.33792, -121.90179






View down the east bank about 50 yards upstream of UPRR crossing at encampment site. Much trash/garbage is strewn all along the bank in the area. GPS 37.33806, -121.90197





View down the east bank about 30 yards upstream of the UPRR crossing at an encampment, top arrow, bottom arrows show cut vegetation.






View from the east bank downstream just upstream of the Union Pacific Railroad Trestle, at encampment trash site. GPS 37.33837, -121.90211





View on the east bank just upstream of the Union Pacific Railroad Trestle of an encampment site. Trash/junk strewn all along the bank. GPS 37.33839, -121.90212






View from the east bank to the west bank about 225 yards upstream of Coleman Ave at a large encampment. GPS 37.33938, -121.90279





View from the east bank to the west bank about 200 yards upstream of Coleman Ave. at a large encampment. GPS 37.33956, -121.90269






View upstream from the east bank to the west bank about 150 yards upstream of Coleman Ave. at a large encampment. GPS 37.33991, -121.90277






View upstream at a large encampment on the east bank from the Coleman Ave. Bridge. GPS 37.34121, -121.90226





View upstream at a large encampment on the east bank from under the Coleman Ave. Bridge. GPS 37.34123, -121.90235





View upstream under the Coleman Ave. Bridge at a homeless toilet area. GPS 37.34143, -121.90227





Guadalupe River - San Jose, CA

November 1998

View of encampment site at salmon trap location, several hundred yards downstream of Coleman Ave. When site was first discovered it was guarded by two pit bulls chained to a GPS 37.34319, -121.90199 tree but several days later they were gone.





View downstream at encampment site and a log/shopping cart salmon trap. CDF&G warden was called, a dead female Chinook salmon was found in the trap and the trap was removed but no one was apprehended. GPS 37.34308, -121.90215






Guadalupe River - San Jose, CANovember 1998View of dead female Chinook salmon found in a log/shopping cart trap about 200 yards
downstream of Coleman Ave. CDF&G warden was called and the trap was removed but no
one was apprehended for poaching.GPS 37.34308, -121.90215






View of flowing but failing outfall about 220 yards downstream of Coleman Ave on the east bank. Water is always flowing at this location & it is used by the homeless as a shower/wash area. Soap/ shampoo containers often litter the area. GPS 37.34332, -121.90237





View of the east bank about 250 yards downstream of Coleman Ave., just downstream from the flowing outfall pipe. GPS 37.34357, -121.90249






Guadalupe River - San Jose, CA

November 1998

View of the east bank about 275 yards downstream of Coleman Ave. at an encampment site right on the river bank.





View of the east bank about 300 yards downstream of Coleman Ave. at another encampment site and wash area.