GUADALUPE - COYOTE RESOURCE CONSERVATION DISTRICT

ENCAMPMENTS - DUMPING

Coyote Creek - San Jose, CA

(Story Road – Highway 237)

888 North First Street Suite # 204
San Jose, CA 95112
Tel. (408) 288-5888 Fax (408) 993-8728
E-mail - gcrcd@pacbell.net





Encampment structure on west bank about 300 yards downstream of Story Road. There are over a half dozen encampments in the area. (GPS 37.32712, -121.86516)





Encampment cluster on east bank about 50 yards downstream of Highway I-280, top arrow. Bottom arrow points to egret. (GPS 37.33058, -121.86764)




Coyote Creek – Encampments/Dumping




Cluster of encampments on east bank about 200 yards downstream of Highway I-280. (GPS 37.33146, -121.86676)





Cluster of encampments on east bank about 220 yards downstream of Highway I-280. (GPS 37.33171, -121.86663)





Cluster of encampments on east bank about 100 yards downstream of Highway I-280. (GPS 37.33171, -121.86663)





View of east bank about 100 yards upstream of Santa Clara St. Bank & channel littered with trash/garbage, including blood stained dressings, arrows, from encampments in the area. GPS 37.34336, -121.87269





View of east bank about 150 yards downstream of Santa Clara St. in Roosevelt Park. Bank is littered with trash from area encampments. GPS 37.34536, -121.87427





View of east bank about 175 yards downstream of Santa Clara St. in Roosevelt Park. Bank is littered with trash/junk from encampments. GPS 37.34549, -121.87426





View of east bank about 175 yards downstream of Santa Clara St. in Roosevelt Park. Bank is littered with trash/junk from encampments. GPS 37.34549, -121.87426






A rare clean encampment on east bank about 250 yards downstream of Santa Clara St. in Roosevelt Park (GPS 37.34583, -121.87418)



Coyote Creek - Encampments/Dumping



A rare clean encampment on east bank about 250 yards downstream of Santa Clara St. in Roosevelt Park (GPS 37.34583, -121.87418)





View of east bank about 200 yards downstream of Santa Clara St. in Roosevelt Park. Arrows show encampment toilet area. GPS 37.34566, -121.87419





View of east bank about 300 yards downstream of Santa Clara St. in Roosevelt Park at cluster of encampments. GPS 37.34657, -121.87375





View of east bank about 325 yards downstream of Santa Clara St. in Roosevelt Park at cluster of encampments.

GPS 37.34665, -121.87371



Coyote Creek – Encampments/Dumping



View of east bank about 200 yards upstream of Julian St. at a large encampment dug into the side of the bank. Purple pipe, arrow, runs from shelter into the creek. GPS 37.34867, -121.87379



Coyote Creek – Encampments/Dumping



View of east bank about 200 yards upstream of Julian St. at a large encampment dug into the side of the bank.

GPS 37.34867, -121.87379






View of east bank about 200 yards upstream of Julian St. at a large encampment dug into the side of the bank.

GPS 37.34867, -121.87379



Coyote Creek - Encampments/Dumping



View of east bank about 140 yards upstream of Julian St. at a large encampment dug into the side of the bank.

GPS 37.34915, -121.87250





View of east bank about 140 yards upstream of Julian St. at a large encampment du into the side of the bank.

GPS 37.34915, -121.87250



Coyote Creek - Encampments / Dumping



View of east bank about 125 yards upstream of Julian St. at a large encampment dug into the side of the bank.

GPS 37.34921, -121.87306





View of west bank about 100 yards upstream of Julian St. at a encampment. There were more encampments further back on the property. GPS 37.34936, -121.87298





Encampment on west bank about 250 yards downstream of Mabury Road. There are numerous encampment clusters along the bank. (GPS 37.36516, -121.87613)



Coyote Creek - Encampments/Dumping



Encampment on west bank about three hundred yards downstream of Mabury Road. (GPS 37.36532, -121.87624)



Coyote Creek - Encampments/Dumping



Encampment on west bank about three hundred yards downstream of Mabury Road. (GPS 37.36534, -121.87640)





Encampment on west bank about three hundred yards downstream of Mabury Road. (GPS 37.36537, -121.87644)



Coyote Creek - Encampments/Dumping



Encampment on west bank about three hundred yards downstream of Mabury Road. (GPS 37.36542, -121.87650)



Coyote Creek - Encampments/Dumping



Encampment on west bank about three hundred fifty yards downstream of Berryessa Road. (GPS 37.369574, -121.884400)





View downstream of an encampment, arrow, just downstream of Hwy I-880 Bridge. There are numerous encampment clusters in the area. GPS 37.38317, -121.90497



Coyote Creek – Encampments/Dumping



Encampment on east bank about fifty yards downstream of Otoole Ave. (GPS 37.38389, -121.90622)